



'Open Data .....The Journey So Far'

Dara Keogh, CEO, GeoDirectory

P: 01 705 7005 E: info@geodirectory.ie W: www.geodirectory.ie





@GeoDirectory.ie





## What is in GeoDirectory?





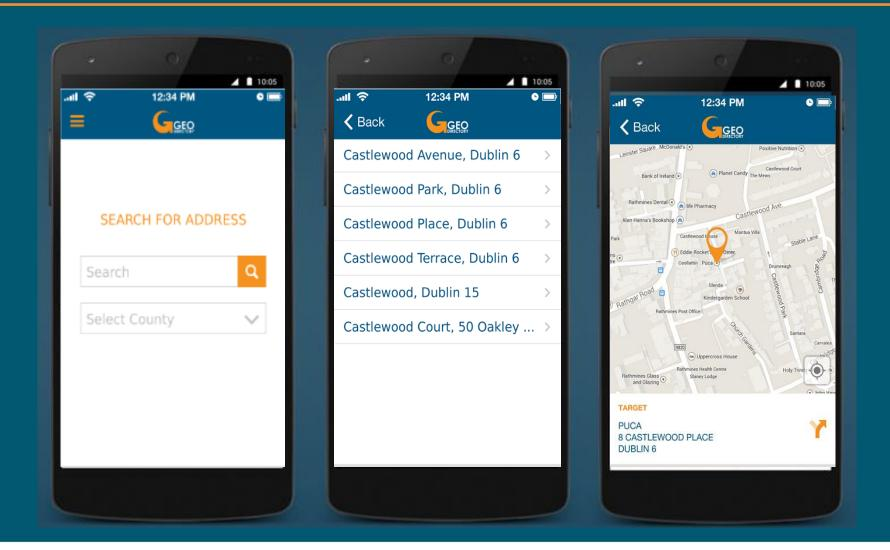


### More than just a free map app!

GeoFindIT was created to visually demonstrate how data can be used. GeoFindIT features just under 3 million address points across the island of Ireland - more addresses than any other Irish app.

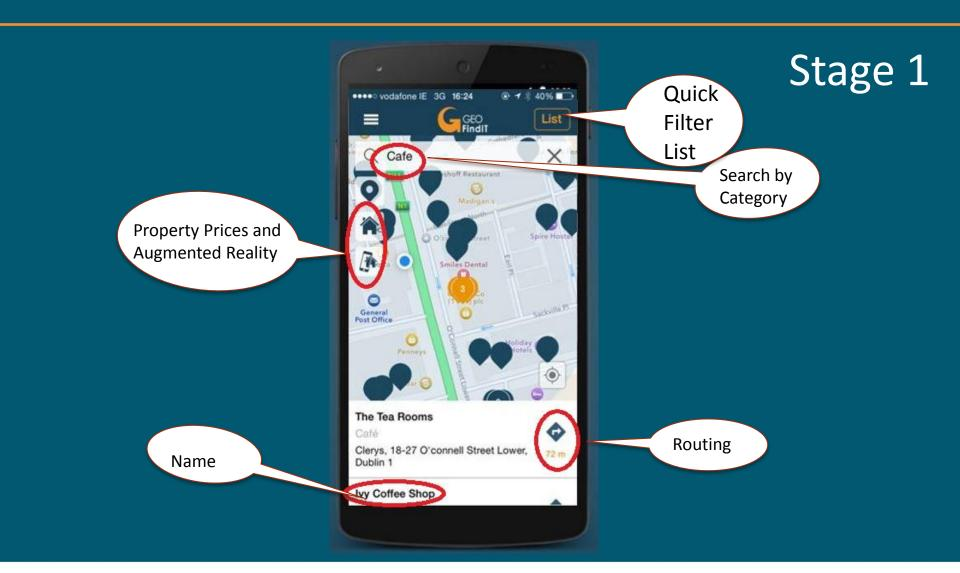


#### **Initial Design – Launched 2014**



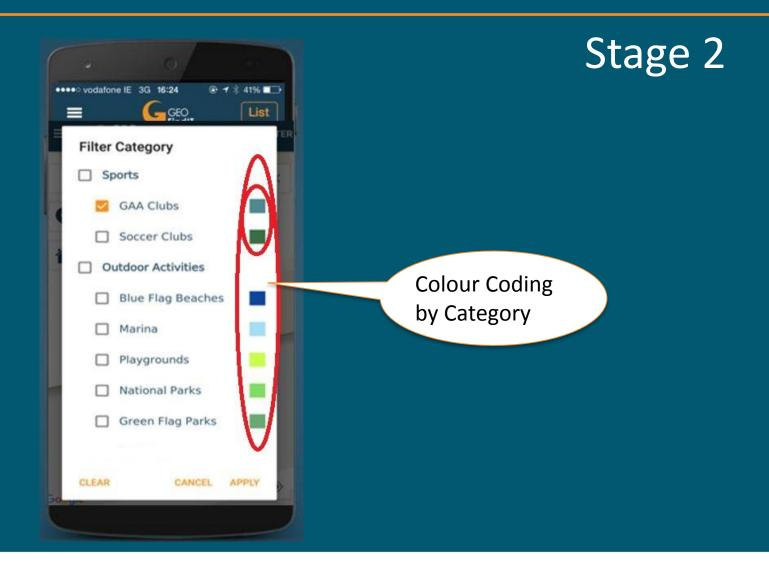


### **Stages in App Development**



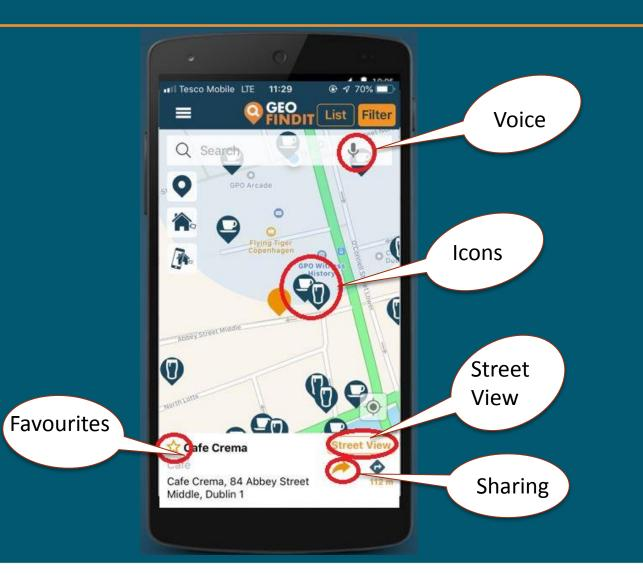


#### **Stages in App Development**





#### **Stages in App Development**

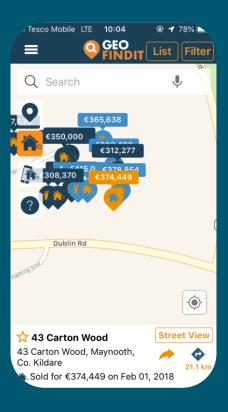


Stage 3

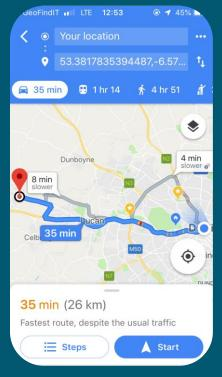


## Property Price Register on GeoFindIT QUENT











**Property Search** 

**Share Options** 

**Route Planner** 

Street View



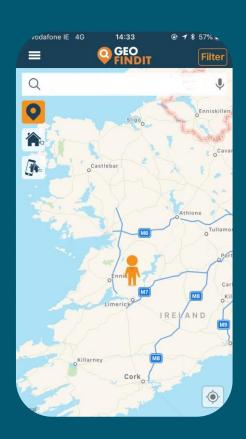


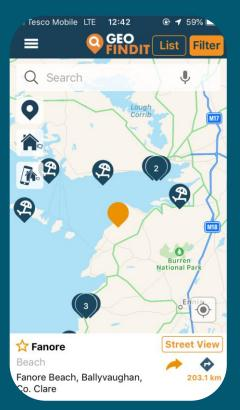
#### **OPEN DATA SETS**



# **Blue Flag Beaches**





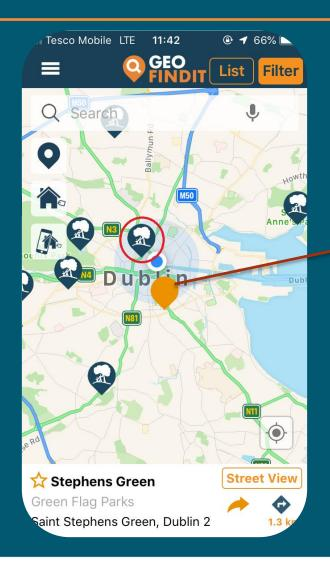






# Green Flag Parks





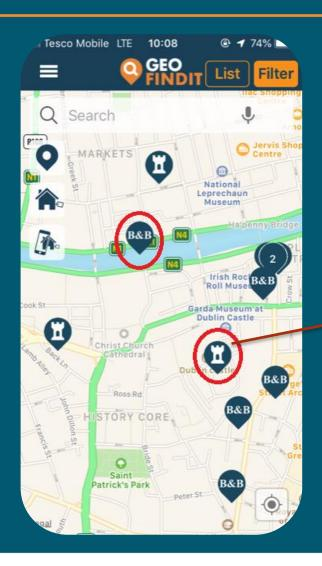


St Stephen's Green: 4 Main Entrance Points



## GeoFindIT Filter: Heritage Sites and B&Bs QGEO



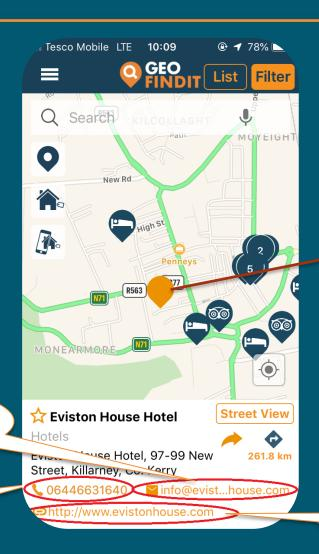




**Dublin Castle: Google Street View** 



#### Hotels





**Eviston Hotel: Google Street View** 

Website address

Tel. number

**Email address** 



## Challenges



- Completeness
- Frequency of updates
- Notification of updates
- Currency of data
- Software & mapping tools to make data work
- Unwillingness to share data

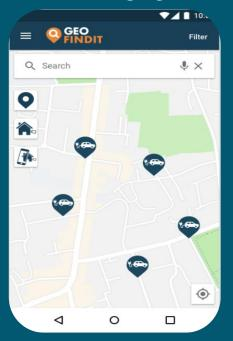


## New Developments – Live Feeds Similar



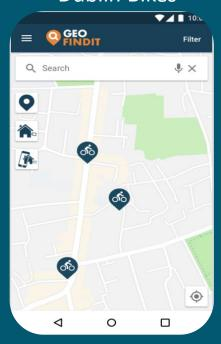


**Electric Charging Points** 



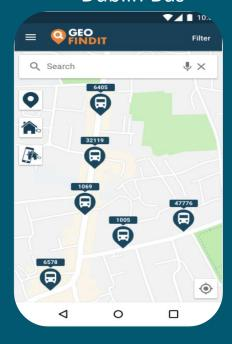


**Dublin Bikes** 





**Dublin Bus** 





# A GeoFindIT Journey





















# A GeoFindIT Journey





















# Any Questions?

#### Contact us at

P: 01 705 7005

**E:** info@geodirectory.ie

W: www.geodirectory.ie







@GeoDirectory.ie



